

1. General information

	Country	France			
Geographical Area	Region	Midi-Pyrénées			
	Inhabitants (3)	1.7 million			
Rural population (1)	% of total population (3)	56.8 %			
	Density - Inhab/km2 (3)	42.6			
Rural area (1)	Km2 (3)	39 045			
	% of total area (3)	86.1 %			
Agricultural area	На (2)	2.5 million			
Total Utilised Agricultural Area (UAA)	% of total territory (4)	56.0%			
Forest and other	На (2)	1.5 million			
wooded land	% of total area (2)	33.3 %			
Total employment	People (2)	1.2 million			
Rural employment (1)	% of total workforce (2)	50.4 %			

Data source: France – Midi-Pyrénées 2014-2020 Rural Development Programme (RDP). Note: (1) OECD definition applies, including intermediate and predominantly rural regions; (2) 2010 data; (3) 2012 data; (4) 2010, calculation based on 2012 total region territory data.



* European Agricultural Fund for Rural Development (EAFRD)

Examples of expected achievements

- To promote lifelong learning the RDP will support training activities for 30 450 participants from the agricultural, food and forestry sectors.
- In addition, the RDP will finance 70 cooperation projects including 20 Operational Groups under the European Innovation Partnership (EIP) on 'Agricultural Productivity and Sustainability'.
- The program intends to support 6 000 farms (13 % of the total) in development and modernization projects.
- Similarly, the RDP plans to support generational renewal support by aiming at 3 000 young farmers' projects (6 % of total farmers) implemented during the entire programming period.
- About 100 agri-food businesses (12 % of total) will benefit from investment projects.
- Compensatory payments to areas with constraints will be paid for around 2.4 million ha.
- The program will support around 70 research projects and investments associated with maintenance, restoration and rehabilitation of remarkable high nature value areas, including Natura 2000 sites.
- The PDR will intervene in favor of more efficient irrigation infrastructure by improving irrigation systems in 10 000 hectares (5 % of the irrigated area).
- Also 23 LEADER Local Action Groups (LAGs) will be supported aiming to cover 90 % of the rural population and provide them with improved services and infrastructure.

Examples of key challenges

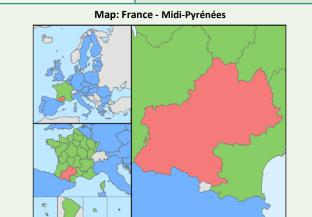
- Midi-Pyrénées is the largest region in France and occupies over 8 % of the national territory.
- Much of the agricultural land is located in areas with constraints (97%), including 38% in the mountain areas.
- This has a strong impact on the yields per hectare and the farm income is relatively low, only reaching 70 % of the national average.
 There is a high risk of land abandonment.
- There is also a great need to maintain farming, particularly in mountain areas, especially in relation to the conservation of agropastoral practices.

Source: DG AGRI, Factsheet on 2014-2020 Rural Development Programme for Midi-Pyrénées, September 2015 http://ec.europa.eu/agriculture/rural-development-2014-2020/country-files/fr/factsheet-midi-pyrenees_frond

FR – Midi-Pyrénées

1	
т	

Primary sector contribution to Gross Value Added (GVA)	% of total (2)	2.6 %		
No of agricultural holdings	No (2)	47 900		
Average farm size	ha UAA/holding (2)	53.0		
High Nature Value farming	% of total UAA (2)	26.5 %		
	Index 2000 = 100	92.5		
Farmland Birds Index (FBI)	From 2000 to 2009 the FB relative abundance of farm decreased by 7.5 %.	2		



2. RDP focus areas: planned expenditure, measures and 2023 targets

This section illustrates each rural development priority (P) with a focus on: the indicative budget per Focus Area (FA) and its breakdown by selected measure; and the relation between the indicative planned total public expenditure and the expected 2023 targets set by the Managing Authority for each focus area. The target indicators identified with the country code (FR_MDP) are specific to the Midi-Pyrénées Programme.

P1 - Knowledge transfer & innovation: Fostering knowledge transfer and innovation in agriculture, forestry, and rural areas

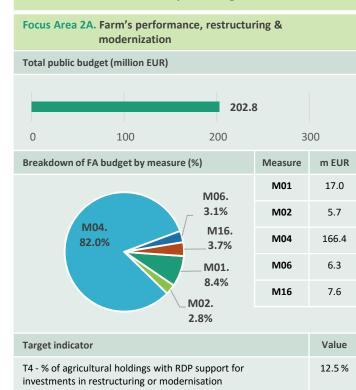
Priority 1 is considered a cross-cutting priority: the budget under Priorities 2 - 6 contributes to the achievement of Priority 1 specific targets.

Focus Area 1A. Innovation & cooperation	Focus Area 1B. Links with research & innovation				
Target indicator	Value	Target indicator	Value		
T1 - % of expenditure under Articles 14, 15 and 35 of Regulation (EU) No 1305/2013 in relation to the total expenditure for the RDP	2.9 %	T2 - Total number of cooperation operations supported under the cooperation measure (Article 35 of Regulation (EU) No 1305/2013) (groups, networks/clusters, pilot projects), of which: Nr of EIP operational groups to be supported (establishment and operation)	70 20		
Focus Area 1C. Lifelong learning & vocational training					

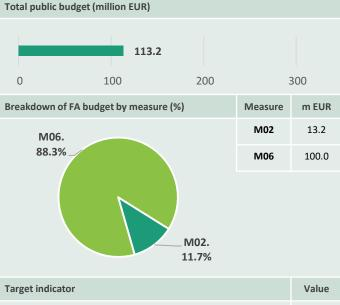
Target indicator		Value
Target indicator		Value

T3 - Total number of participants trained under Article 14 of Regulation (EU) No 1305/2013	30 450

P2 – Competitiveness: Enhancing farm viability and competitiveness of all types of agriculture in all regions and promoting innovative farm technologies and sustainable management of forest



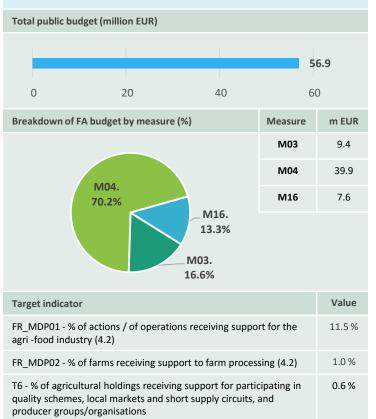
Focus Area 2B. Entry of skilled/younger farmers





P3 – Food chain & risk management: Promoting food chain organisation, including processing and marketing of agricultural products, animal welfare and risk management in agriculture



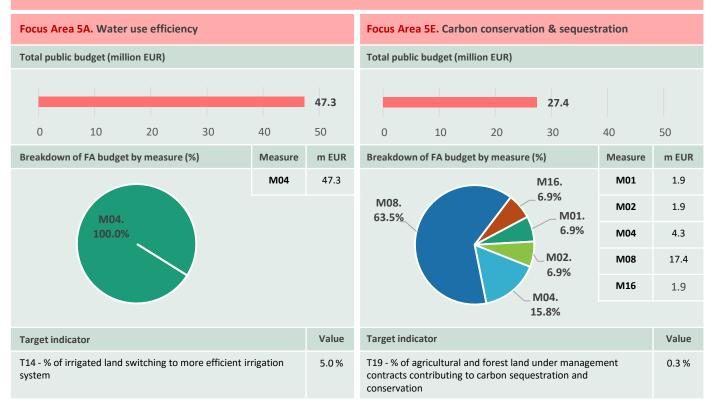


P4 – Ecosystems management: Restoring, preserving and enhancing ecosystems related to agriculture and forestry

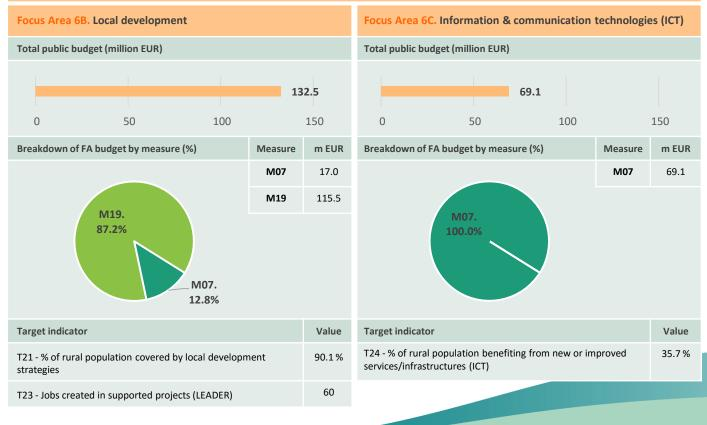
loresti	У										
Focus Areas		Total public budget (million EUR)									
 4A. Biodiversity's restoration, preservation & enhancement 4B. Water management 4C. Soil erosion & soil management 		0	500	1 000	1 258.0 1 5						
Target indicator	Value	Breakdown of FA bu	dget by measur	e (%)	Measure	m EUR					
FR_MDP03 - % forest area affected by the Natura 2000	8.0 %				M04	1.9					
forest contracts				M04. 0.1% M07.	M07	11.3					
T9 - % of agricultural land under management contracts supporting biodiversity and/or landscapes	9.1 %			0.9%	M10	90.8					
			13. 4%	M10.	M11	91.7					
T10 - % of agricultural land under management contracts to improve water management	4.6 %	04.		7.2%	M12	0.2					
T12 - % of agricultural land under management contracts to improve soil management and/or prevent soil erosion	1.8 %			M11. 7.3% 0.0%	M13	1 062.1					



P5 - Resource efficiency & climate: Promoting resource efficiency and supporting the shift towards a low carbon and climate resilient economy in agriculture, food and forestry sectors

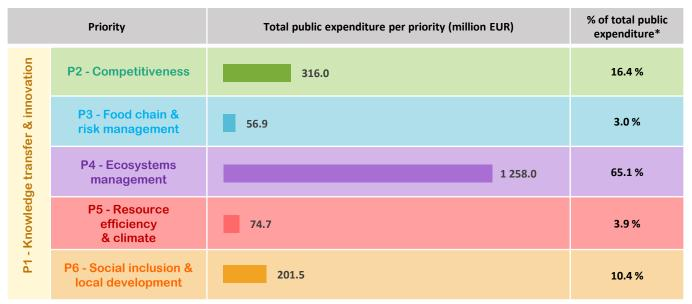


P6 - Social inclusion & local development: Promoting social inclusion poverty reduction and economic development in rural areas



3. Planned expenditure per priority

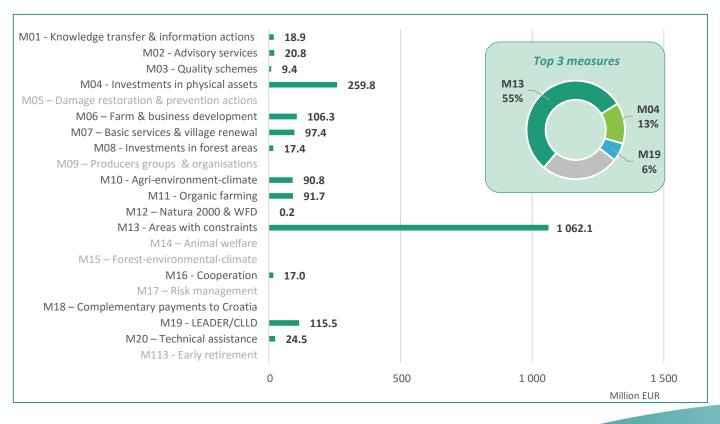
The following table shows how the planned total public expenditure (comprising the EAFRD support and the national contribution) is allocated between rural development priorities. Priority 1 is considered to be cross-cutting and no separate financial allocation is shown as the expenditure is distributed across other focus areas.



* Figures do not add up to 100 % because the budget for technical assistance is not included. The budget for technical assistance is available in Section 4.

4. Planned expenditure per measure (million EUR)

The following chart shows the indicative planned total public expenditure per measure (comprising the EAFRD support and the national contribution). The measures illustrated in the chart are the complete list of measures selected within the RDP. Measures in color light gray were not selected by the region.



5. Choice of measures by priority and focus areas

The following chart shows which priorities and focus areas are selected in the RDP and the combination of measures used to address them. For each measure the budget breakdown per focus area is given. Priority 1 is considered to be cross-cutting and no separate financial allocation is shown as the expenditure is distributed across other focus areas. Expenditure under Priority 4 is programmed for the priority as a whole, not for individual focus areas.

Priority	P1 Knowledge transfer & innovation		Com	P2 Competi- tiveness P3 Food chain & risk manage- ment P4 Ecosystems management		Ecosystems Resource efficiency &		e efficiency &		inclu	P6 Social sion & /elopm	local								
Focus Area	1A - Innovation & cooperation	1B - Links with research & innovation	1C - Lifelong learning & vocational training	2A - Farm's performance, restructuring & modernisation	2B – Entry of skilled/younger farmers	3A - Agri-food chain integration & quality	3B - Risk prevention & management	4A – Biodiversity's restoration, preservation & enhancement	4B - Water management	4C - Soil erosion & soil management	5A - Water use efficiency	5B - Energy use efficiency	5C - Renewable sources & waste management	5D - Greenhouse Gas & ammonia emissions	5E - Carbon conservation & sequestration	6A - Diversification & job creation	6B - Local development	6C – ICT - Information & communication technologies	Total	Planned expenditure (million EUR)
M01 - Knowledge transfer & information actions				90%											10%				100%	18.9
M02 - Advisory services				27%	64%										9%				100%	20.8
M03 - Quality schemes						100%													100%	9.4
M04 - Investments in physical assets				64%		15%			1%		18%				2%				100%	259.8
M05 – Damage/restoration /prevention actions																				
M06 – Farm & business development				6%	94%														100%	106.3
M07 – Basic services & village renewal									12%								17%	71%	100%	97.4
M08 - Investments in forest areas															100%				100%	17.4
M09 – Producers groups & organisations																				
M10 - Agri-environment- climate									100%										100%	90.8
M11 - Organic farming									100%										100%	91.7
M12 – Natura 2000 & WFD									100%										100%	0.2
M13 - Areas with constraints									100%										100%	1062.1
M14 – Animal welfare																				
M15 – Forest- environmental-climate																				
M16 - Cooperation				44%		44%									11%				100%	17.0
M17 – Risk management																				
M18 – Complementary payments to Croatia																				
M19 - LEADER/CLLD																	100%		100%	115.5

6. Additional info

Date of RDP approval	17/09/2015
French National Rural Network	Le Réseau Rural Français http://www.reseaurural.fr/
Managing authority	Conseil Régional Midi-Pyrénées
Paying agency	Agence de Services et de Paiements
Coordination body	Mission de Coordination des Organismes Payeurs
RDP country documents	http://ec.europa.eu/agriculture/rural-development-2014-2020/country-files/fr_en.htm
National Partnership Agreement summary	http://ec.europa.eu/contracts_grants/pa/partnership-agreement-france-summary_en.pdf
Partnership Agreement	http://www.europe-en-france.gouv.fr/L-Europe-s-engage/Accord-de-partenariat
Rural Development Regulation 2014-2020	Regulation (EU) Nº 1305/2013 of the European Parliament and of the Council on support for rural development by the European Agricultural Fund for Rural Development (EAFRD) [PDF en]

Source of information: All data and the figures presented in this summary come from the European Commission approved version of the Midi-Pyrénées 2014-2020 Rural Development Programme. The examples of expected achievements and key challenges on page 1 were retrieved from: DG AGRI, Factsheet on 2014-2020 Rural Development Programme for Midi-Pyrénées, Month year.

Disclaimer: This document aims to provide an accessible summary of selected RDP content. The information provided should not be considered a comprehensive account of the original RDP content.

Summary version: Version 1

Last updated: December 2015

Corresponding RDP: Midi-Pyrénées 2014-2020 RDP, code 2014FR06RDRP073, version 1.3, approved 17/09/2015.



ENRD Contact Point Rue de la Loi, 38 Boîte n.4 - 1040 Brussels, Belgium Tel. +32 2 801 38 00 email: info@enrd.eu website: http://enrd.ec.europa.eu/